

## MEADOW GREEN ESTATES NO. 3 DRAIN AND BELLE COOK DRAIN

# NOTICE OF DAY OF REVIEW OF APPORTIONMENTS AND REVIEW OF DRAINAGE DISTRICT BOUNDARIES

DATE: Thursday, July 29, 2021 **TIME:** 9:00 a.m. to 5:00 p.m.

**LOCATION:** Ottawa County Water Resources Commissioner's Office

12220 Fillmore Street

**Room 141** 

West Olive, MI 49460

QUESTIONS: (616) 994-4530

The Ottawa County Water Resources Commissioner will hold a Day of Review of Apportionments and Review of Drainage District Boundaries on the above date, time, and location. The Day of Review is an opportunity to review the tentative apportionments of benefit for each parcel and municipality within the drainage districts. Maps of the proposed drainage district boundary revisions can be found included with this Notice and on the Water Resources Commissioner's website at: https://www.miottawa.org/departments/drain/

The Water Resources Commissioner, engineers and/or other staff members will be available to assist individuals throughout the day and make revisions to the boundaries or apportionments where necessary. There is no need to schedule an appointment for a specific time on the Day of Review. The computation of costs for the drains will also be available at the Day of Review. Drain assessments are collected in the same manner as property taxes and will appear on your winter tax bill. If drain assessments are being collected for more than one (1) year, you may pay the assessment in full with any interest to date at any time and avoid further interest charges.

Persons with disabilities needing accommodations for effective participation in the Day of Review should contact the Water Resources Commissioner's Office at the number noted above (voice) or through the Michigan Relay Center at 7-1-1 (TDD) at least 24 hours in advance of the Day of Review to request mobility, visual, hearing, or other assistance.

Comments on the apportionment of benefits and drainage district boundaries may be submitted to the Water Resources Commissioner in writing before the date of the Day of Review to 12220 Fillmore Street, Room 141, West Olive, MI 49460, or electronically to <a href="waterresourcescommissioner@miottawa.org">waterresourcescommissioner@miottawa.org</a>. Comments may also be submitted in writing or verbally at the Day of Review. Comments submitted in advance must be received by the Water Resources Commissioner prior to the Day of Review to ensure consideration.

You may appeal the Water Resources Commissioner's decision to revise the drainage district boundaries to the Ottawa County Circuit Court within ten (10) days, and you may also appeal the determination of apportionments to the Ottawa County Probate Court within ten (10) days.

The following is a list of any county, township, city, and village to be assessed at large in Ottawa County in the Drainage District:

### **MEADOW GREEN ESTATES NO. 3 DRAIN**

Ottawa County
City of Coopersville

### **BELLE COOK DRAIN**

Ottawa County Tallmadge Charter Township

A description of the lands constituting the Drainage District is as follows:

### **MEADOW GREEN ESTATES NO. 3 DRAIN**

City of Coopersville Township 8 North, Range 14 West Section 28

### **BELLE COOK DRAIN**

Tallmadge Charter Township Township 7 North, Range 13 West Sections 13-14 and 23-24

Joe Bush Ottawa County Water Resources Commissioner

### **EXHIBIT B-1**

### JOE BUSH

### OTTAWA COUNTY WATER RESOURCES COMMISSIONER MEADOW GREEN ESTATES NO. 3 DRAIN DISTRICT

SECTIONS 22 & 23, CITY OF COOPERSVILLE, T8N, R14W,



SITE LOCATION



RESOURCES COMMISSIONER MEADOW GREEN ESTATES NO. 3 DRAIN DISTRICT OTTAWA COUNTY WATER

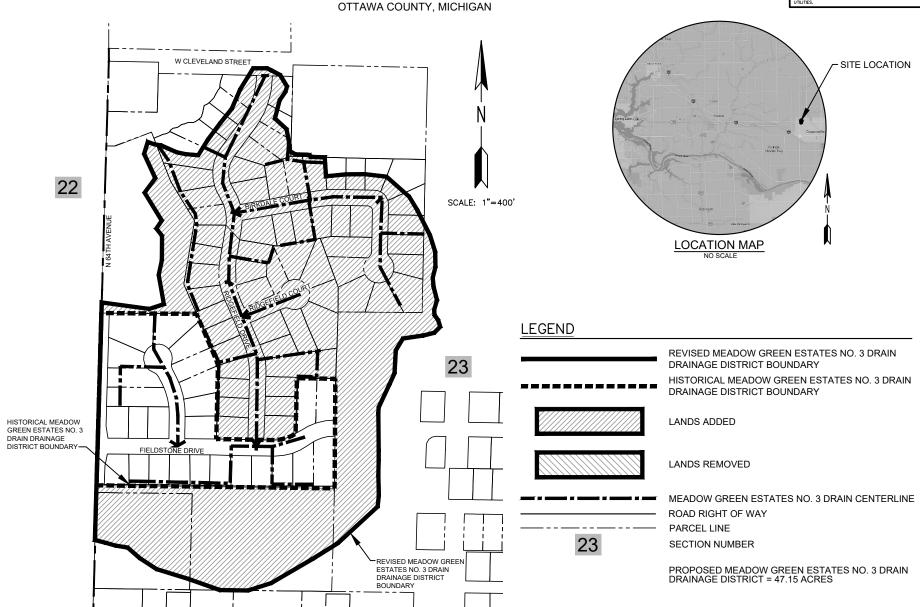
JOE BUSH

PROJECT NO

19045 SHEET NO.

1 of 1

LANDS ADDED / REMOVED EXHIBIT



### **EXHIBIT B-1** JOE BUSH

OTTAWA COUNTY WATER RESOURCES COMMISSIONER

### BELLE COOK DRAIN DRAINAGE DISTRICT

PARTS OF SECTIONS 12. 13. 14. 23 & 24 TALLMADGE TOWNSHIP, T7N, R13W OTTAWA COUNTY, MICHIGAN



THE LOCATIONS OF EXISTING UNDERGROUND UTUTIES ARE
LOCATIONS OF EXISTING UNDERGROUND UTUTIES ARE
INDEPENDENTLY VERWED BY THE OWNER OR THE
LOCATION OF THE CONTRACTOR SHALL DETERMINE THE
EXAMPLE OF THE CONTRACTOR SHALL DETERMINE THE
LOCATION OF THE CONTRACTOR SHALL DETERMINE THE
LOCATION OF THE CONTRACTOR SHALL DETERMINE THE
COCASIONED BY THE CONTRACTOR'S FAULURE TO EXACTLY
UNDERSON-BIBLE SHAPE ANY AND ALL DIMERGROUND
UNDERSON SHAPE SHAPE ANY AND ALL UNDERGROUND
UNDERSON SHAPE SHAPE SHAPE SHAPE SHAPE

OF THE SHAPE SHAPE SHAPE SHAPE SHAPE SHAPE SHAPE

OF THE SHAPE SHAPE SHAPE SHAPE SHAPE SHAPE SHAPE

OF THE SHAPE SHAPE SHAPE SHAPE SHAPE SHAPE SHAPE

OF THE SHAPE SHAPE SHAPE SHAPE SHAPE SHAPE SHAPE SHAPE SHAPE

OF THE SHAPE SH



4063 Grand Oak Drive Suite A109 Lansing, MI 48911 517.887.1100 Suite 1 MI 494 743.70



DITAWA COUNTY WATER RESOURCES COMMISSIONER
BELLE COOK DRAIN DRAINAGE DISTRICT
PARTS OF SECTIONS 12, 13, 28 & 24 TALLMADGE TOWNSHIP, 77N, R13W,
OTTAWA COUNTY MICHIGAN JOE BUSH

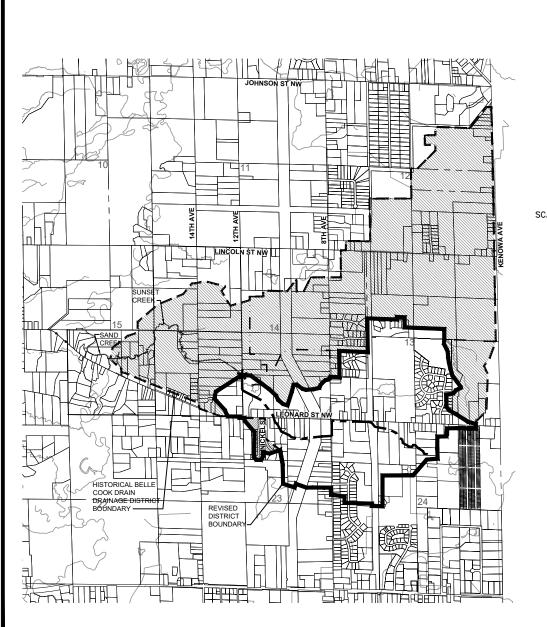
OTTAWA COUNTY WATER

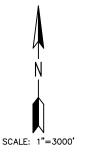
PROJECT NO. 14007

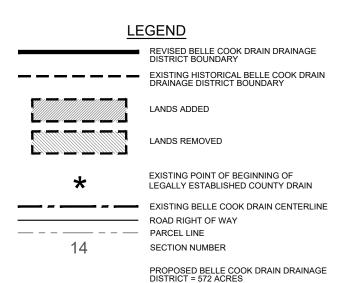
SHEET NO.

1 of 1

LANDS ADDED / REMOVED EXHIBIT







SITE LOCATION

LOCATION MAP

# FAQs

Joe Bush
Ottawa County
Water Resources Commissioner



# FREQUENTLY ASKED QUESTIONS about the Day of Review of Drainage District Boundaries and Review of Apportionments

### What is a Day of Review of District Boundaries?

The Michigan Legislature passed a law in 2013 to allow revisions to historical drainage district boundaries when recommended by a licensed engineer.

Property owners can review changes with the Drain Office staff during the Day of Review. The proposed boundary revisions can be found on the map included with the notice you received and in more detail at the Ottawa County Water Resources Commissioner's website

https://www.miottawa.org/departments/drain/

### What is a Drainage District?

A drainage district is the land area that benefits from the drain. The drainage district makes up the watershed that contributes water to the drain. Each property and municipality within the drainage district pays for maintenance and improvement of the drain.

### Why are the boundaries being revised?

Revisions are recommended because the historic drainage district boundaries do not accurately reflect the current watershed of the drain.

### What is a Day of Review of Apportionments?

A Day of Review of Apportionments provides an opportunity for property owners to review the percent of benefit of the drain assigned to their property. The apportionments of benefit are based on acreage, land use, and other factors. The apportionments determine the assessment amount for each property for costs of construction or maintenance.

### Why are the apportionments being revised?

Parcel apportionments are being revised to more accurately reflect the percentage of benefit that each property receives from the drain.

If a parcel is on the outer boundary of a drainage

district, it is possible that only a portion of the parcel will be assessed.

### Why did I receive a notice?

Notices went out to the following property owners:

- Properties being added to the Drainage
   District. The properties were not previously in the
   drainage district, but the engineers determined
   that the properties are within the drain's
   watershed.
- Properties being removed from the Drainage
   District. The properties were previously in the
   drainage district, but the engineers determined
   that the properties are not in the drain's
   watershed.
- Properties currently in the Drainage District and proposed to remain in the Drainage District. There is no change in terms of boundaries for these properties.

All property owners subject to an assessment were sent a copy of the notice.

### When do I receive my drain assessment?

Drain assessments are included on your Winter Tax bill, and are only levied when costs are incurred for the drain. Assessment amounts vary from year to year.

#### What is my assessment amount?

If your property is subject to an assessment, estimated assessment amounts are included in your notice, and are also available at the Day of Review.

### Do I have to attend the Day of Review?

You are not required to attend the Day of Review.

### How can I get more information?

Visit our website at

https://www.miottawa.org/departments/drain/ or call (616) 994-4530.